



State Project No. 167-108

Public Information Meeting

Route 15 Wilbur Cross Parkway
Through West Rock Ridge

Town of Woodbridge, Town of Hamden & City of New Haven

June 7, 2017, 7:00 PM
New Haven Hall of Records
200 Orange Street, New Haven, CT



Project Roles

CTDOT Division of Bridges, Bridge Consultant Design Unit

- Oversight/Liaison/Coordination of Design Consultant
 - Theodore Nezames, Manager of Bridges
 - Timothy Fields, Principal Engineer
 - David Cutler, Supervising Engineer
 - Derick Lessard, Project Engineer

CTDOT Office of Environmental Planning

- Coordination/Review of Environmental Aspects
 - Kevin Fleming, Planner
 - Amanda Saul, Planner
 - Chris Samorajczyk, Planner
 - Scott Speal, NRS Archaeologist



Project Roles

CTDOT Interchange 59 Project Team

- Independent utilities and stand-alone projects
- Continual coordination
 - Project No. 92-672
 - Scott Bushee, Supervising Engineer
 - Long-term Improvements
 - Marissa Washburn, Supervising Engineer



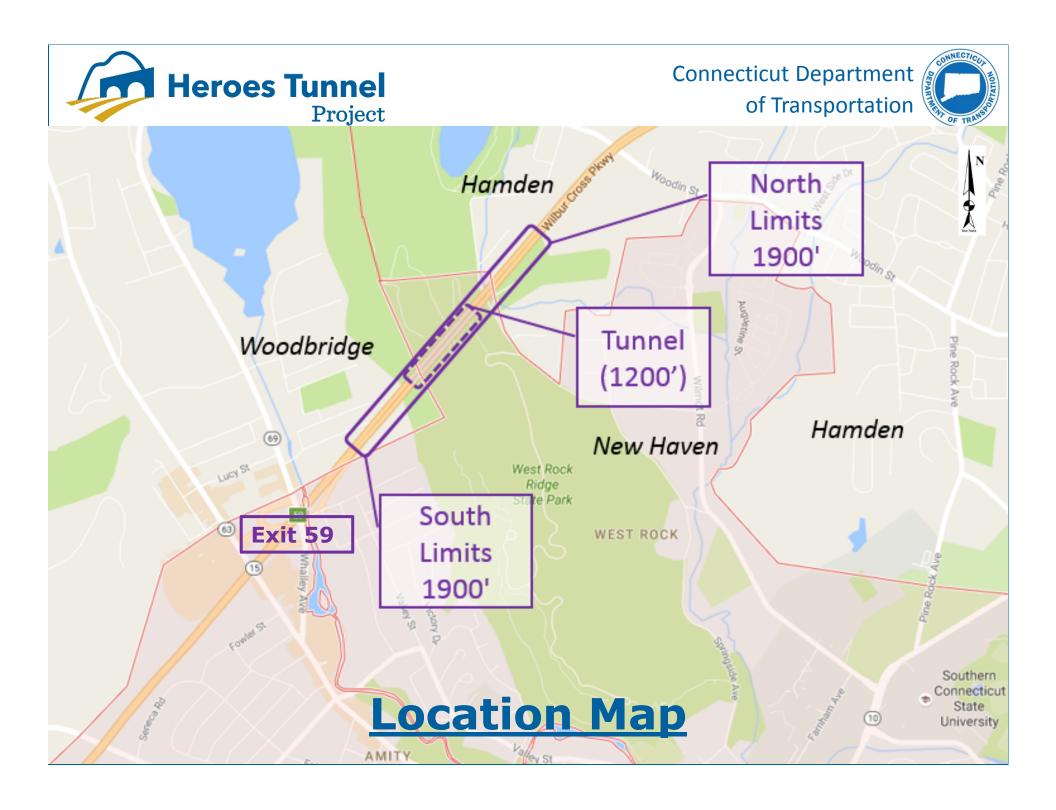
Project Roles

Federal Highway Administration (FHWA)

- Federal Funding Anticipated
- Review of Environmental Assessment and Design Plans
 - Timothy Snyder, Area Engineer
 - Christopher Hansen, Environmental Protection Specialist

CDM Smith

- Retained as Design Consultant Engineer
- Tunnel inspection and preliminary engineering report
 - Mike Egan, Principal, Project Manager
 - Dave Sousa, Public Engagement
 - Mohammad Jafari, Tunnel Designer









Purpose of Project

- Tunnel Inspected Once per Year (Biennial and Special Inspections)
- Most current inspection has given the Tunnel an overall rating of "Poor"
- "Poor" rating is not an indication of an imminent safety issue
- Project scope to address safety, structural, and geometric deficiencies.



Tunnel Description

- Opened in 1949 Wilbur Cross Parkway
- Eligible for Listing on State/National Historic Register
- Only Highway Tunnel Through Natural Land Form in CT
 - Carries 70,000 vehicles per day
- Each Barrel 1,200' long, 28' wide, 11' Lanes, 6" shoulders
 - Standards Require 12' Lanes, 8' left and 10' right shoulder
- Non-Compliance w/Tunnel Standards/Requirements
 - Geometrics, Ventilation and Emergency Systems
- CDM Smith 2009 Inspection: Need for Rehabilitation



Existing Conditions

- Significant Deterioration
 - Prior Biennial Reports
 - CDM Smith Inspection/Study
- Peak Hour Congestion
 - Recurring Bottlenecks
- Substandard Shoulder Widths create emergency response constraints
- Does not meet current standards for electrical, mechanical or fire protection systems






Tunnels

- Ground Water Infiltration
 - Walls/Ceiling Stalagmites
 - Freeze/Thaw Conditions
 - Falling Icicles
- Cross Section Deficient
 - 28' Existing Width
 - 50' Required (2 Lanes)
 - (includes two 4' curbs)
- Frequent Maintenance
 Requires Tunnel Closures –
 Shifting Traffic





Tunnel Walls





Tunnel Wall





Tunnel Wall





Tunnel Wall





Tunnel Ceiling





Tunnel Ceilings



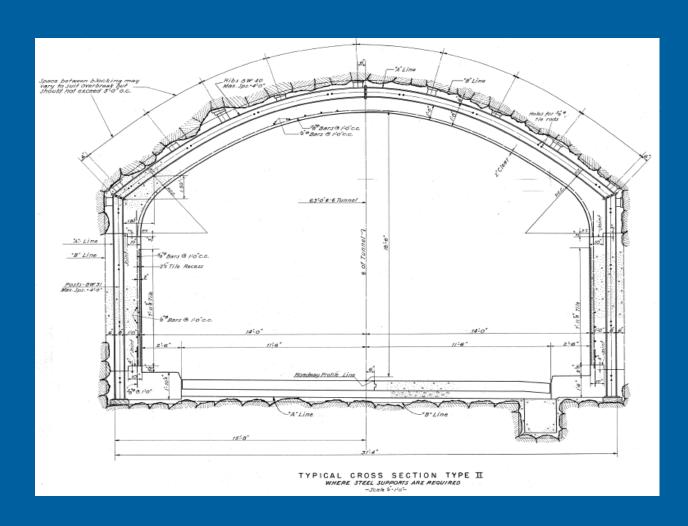


Tunnel Ceiling





Typical Cross Section at Steel Framing





Steel Framing (before concrete)





Rehabilitation Report Summary

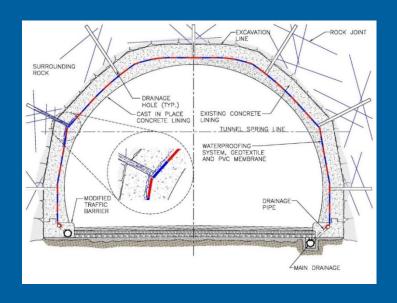
- November 2014 Alternative Construction Options Study and September 2016 Supplement
 - Several Options Evaluated:
 - Construction Methods
 - Construction Duration
 - Construction Schedule (Staging)
 - Cost
 - Traffic Impacts
 - Construction Complexity
 - Anticipated Useful Life





Rehabilitation Options

- Rehabilitation Options Evaluated in 2014 Report:
 - Rehabilitation of Existing Tunnel by Complete shutdown of one barrel.
 - Rehabilitation of Existing Tunnel by Partial shutdown of one barrel.



- Significant Traffic Impacts During Lane Closures
- Geometrics Not Correctable Within Existing Tunnel Widths
- Structural Integrity of Tunnels
- Ground Water Infiltration

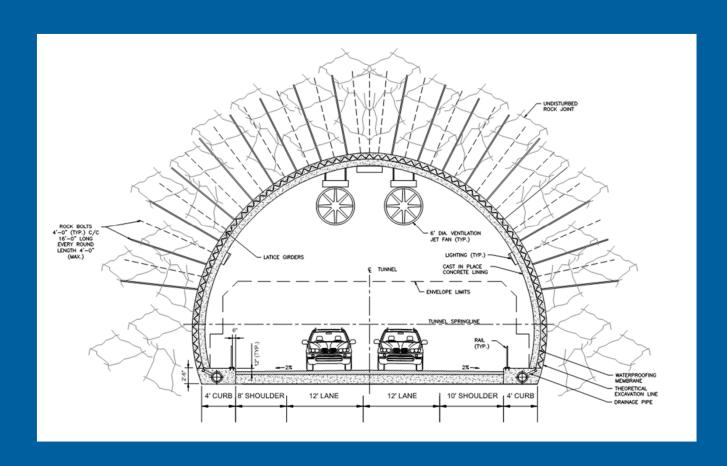


Reconstruction Options

- Reconstruction Options Evaluated in 2014 Report and 2016 Supplement:
 - New One Lane Tunnel, Rehabilitate Existing Tunnels.
 - New Two Lane Tunnel, Rehabilitate Existing Tunnels.
 - Enlarge Existing Tunnels, while maintaining traffic, using Protective Shield.
 - Construct a Temporary Bypass Tunnel, then Enlarge Existing Tunnels.
 - The 2014 Report and 2016 Supplement presents combinations of construction sequencing scenarios to assess traffic impacts and future level of service.
 - Reconstruction can provide additional service life and meet future traffic flow capacity



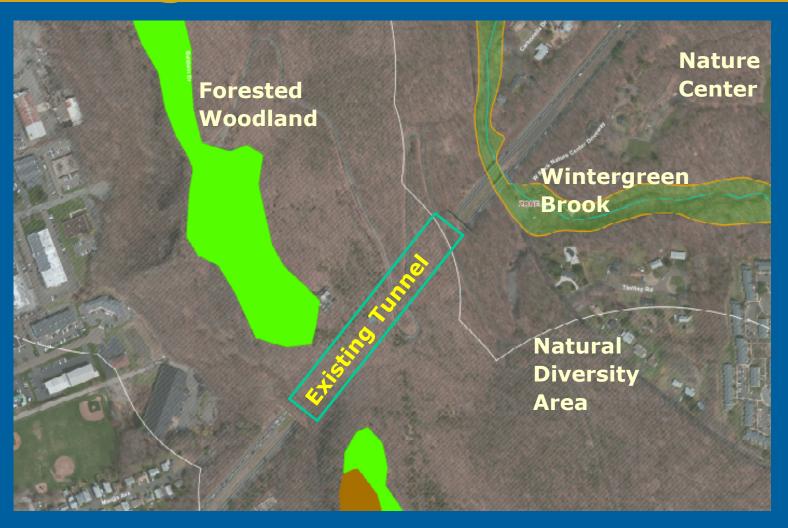
New/Reconstructed Tunnel Barrel



Two Lane Tunnel Cross Section



Existing Environmental Resources





Environmental Document/Process

- Prepare Environmental Document
 - Alternative Analysis Including No Build
 - NEPA/CEPA* Processes
 - Potential Environmental Impacts of All Alternatives
 - Public Outreach
- Preliminary Design
 - Preferred Alternative
 - Construction Staging Impacts

*National Environmental Policy Act / Connecticut Environmental Policy Act






Environmental NEPA/CEPA Tasks

- Prepare Environmental Assessment (EA)/ Environmental Impact Evaluation (EIE)
 - Establish Purpose and Need Statement
 - Conduct Field Studies
 - Evaluate Alternatives
 - Consider Construction/ Post-Construction Impacts
- Consider Sensitive Resources:
 - West Rock Nature Center (City)
 - Wintergreen Brook
 - West Rock Ridge State Park
 - Historic Designation



West Rock Ridge State Park Hamden/New Haven

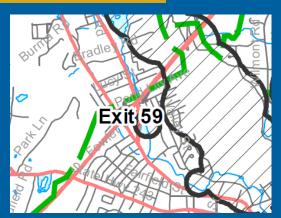
Take in the views of New Haven Harbor and Long Island Sound





Environmental NEPA/CEPA*

- Air quality
- Water quality
- Noise
- Groundwater
- Wetlands, water bodies and floodplains
- Archaeological/Cultural resources
- Recreational Resources
- Natural communities, including endangered animal and plant species
- Aesthetics
- Traffic





^{*}National Environmental Policy Act / Connecticut Environmental Policy Act



Public Involvement

Includes:

Identification and Engagement of Stakeholders

Project Website and Social Media

 Email Bulletins to Interested Citizens and Community Groups





Public Involvement

Includes Various Meetings:

- Outreach Events (Pop-Ups)
- Informational Meetings or Open Houses
- Formal Public Meeting(s)









Potential Stakeholders

Large Employers/ Business Orgs:

- Southern CT State University
- Sikorsky
- Yale University
- Greater New Haven Chamber of Commerce
- REX Regional Economic Xcelleration
- Yale-New Haven Hospital

Governmental:

- Elected Officials (Local, State & Federal)
- South Central Council of Gov'ts
- CT Dept. of Energy & Environmental Protection
- Federal Highway Administration
- U.S. Environmental Protection Agency

Non-Profit Orgs:

- CT Association for Community Transportation
- AAA of Southern New England
- CT Coalition for Environmental Justice
- CT Fund for the Environment
- Economic
 Development Corp. of
 New Haven
- CT Technology Council
- New Haven Urban Design League
- Elm City Cycling
- CT Business & Industry Association

Municipalities:

- Town of Woodbridge
- Town of Hamden
- City of New Haven

Transportation Providers:

- CT Transit
- Greater New Haven Transit District
- · CT Rides
- · CTDOT



Next Steps

- <u>Early Field Work:</u> Next 6-9 months
 - Topographical Survey
 - Endangered Species Survey
 - Archaeological Survey
- NEPA/CEPA Document Studies: Next 18 months
 - Alternative Analysis
 - Environmental Assessment/Environmental Impact Evaluation
- Preliminary Design: After NEPA/CEPA
 - Advance preferred alternative to 30% Design Level





THANK YOU!

Project Contact Information:

Mr. David A. Cutler, P.E.
Transportation Supervising Engineer
Connecticut Department of Transportation
Bureau of Engineering and Construction
2800 Berlin Turnpike, Newington, CT 06131
860-594-3210
David.Cutler@ct.gov



Project Website:

http://www.ct.gov/dot/heroes-tunnel